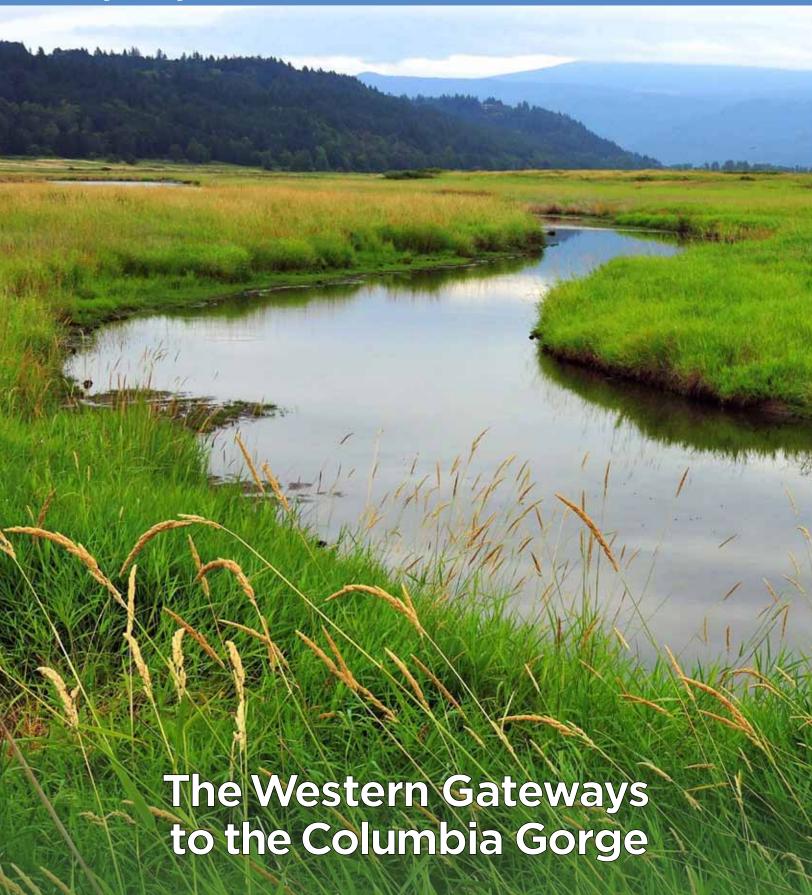
# Friends of the Columbia Gorge

Protecting the Gorge Since 1980

Summer 2018 Newsletter



#### Friends of the Columbia Gorge

Founder Nancy Russell, 1932-2008

#### **Board of Directors**

Geoff Carr Chair Debbie Asakawa Vice Chair Secretary/Treasurer Kari Skedsvold Annie Munch Pat Campbell John Nelson\* Greg Delwiche Carrie Nobles Gwen Farnham Buck Parker\* John Harrison Lisa Berkson Platt Wes Hickey\* Mia Prickett Temple Lentz Vince Ready\* David Michalek\* Meredith Savery Patty Mizutani

#### **Board of Trustees - Land Trust**

John Nelson\* David Michalek\*

President Secretary/Treasurer

Pat Campbell **Dustin Klinger** Barbara Nelson **Buck Parker\*** Rick Ray\* John Baugher

Land Trust Advisor

#### Staff

Nathan Baker Senior Staff Attorney Mika Barrett Stewardship Volunteer Coordinator Dan Bell **Land Trust Director** Kyle Broeckel Database Maintenance Associate Peter Cornelison\* Field Representative Pam Davee **Development Officer Burt Edwards Communications Director** Kevin Gorman **Executive Director** Stan Hall Digital Content Specialist Kate Harbour Membership Coordinator Maegan Jossy Outreach Manager **Conservation Director** Michael Lang **Outdoor Programs Coordinator** Kate Lindberg Libby Martin **Development Assistant** Kate McBride\* Accreditation Manager Staff Attorney Steve McCoy Ingrid Nylen **Events Assistant** Ryan Rittenhouse Conservation Organizer Trail Ambassador Coordinator Ali Smith Renee Tkach\* Gorge Towns to Trails Manager

Finance Director

**Development Director** 

Land Stewardship Coordinator

\*Gorge Area Residents

#### **Published May 2018**

#### **Publications:**

Paige Unangst

Sara Woods\*

Sandy Wright

Newsletter Design: Kathy Fors and Kathleen Krushas / To the Point Collaborative Editor: Betsy Toll / Lumin Creative Services

#### **Portland Office:**

333 SW Fifth Ave., Suite 300, Portland, OR 97204 503-241-3762


#### **Hood River Office:**

205 Oak St., Suite 17, Hood River, OR 97031 541-386-5268

#### Washougal Office:

887 Main St., Suite 202, Washougal, WA 98671 360-334-3180





## Celebrate Get Outdoors Day on June 9

riends of the Columbia Gorge, **d** in partnership with land trusts across Oregon and Washington, is encouraging Gorge lovers to take part in the 11th annual National Get Outdoors Day this spring.

National Get Outdoors Day is intended to encourage healthy, active, outdoor fun all across the country. In Oregon and Washington, dozens of land trusts are hosting events on Saturday, June 9, to connect the public to the great outdoors and highlight the work of land trusts to protect our forests, rivers, and farms.

The Friends of the Columbia Gorge Land Trust maintains more than 1,400 acres in the Gorge, including two properties, Lyle Cherry Orchard and Mosier Plateau, that are open to the public for hikes and enjoyment. You can find directions to those trails and many more on our website at gorgefriends.org/hikes.

Enjoy the beauty of these land trust spaces this summer, and learn why each property is important to our conservation efforts at gorgefriends.org/landtrust.

To find out more about the national program, visit nationalgetoutdoorsday.org. Entry into all Washington State Parks is free that day.

Share your photos, videos, and more at #GetOutdoorsOR.

### Stay Connected with Friends

Action Alerts: Stay updated on conservation threats to the Gorge and

how to take action.

**Hiking E-news:** Receive updates on Friends' guided outings, stewardship

work party announcements, trail alerts, suggested

seasonal hikes, and other hiking-related news.

**Monthly E-news:** Keep updated on Friends' work, upcoming events and

news, volunteer efforts, ways to get involved, and more.



gorgefriends.org/subscribe





@gorgefriends

Cover: Steigerwald National Wildlife Refuge is Washington's western gateway to the Columbia Gorge. Photo: Debbie Asakawa

### Director's Letter

early twenty years ago, when I was just starting as the executive director of Friends of the Columbia Gorge, I had the opportunity to hike with author and noted wildflower expert Russ Jolley. Though Russ was in his seventies, he was a rock star of our Gorge hiking program and I felt lucky to have him to myself that day. As we hiked, I kept thinking about something I had read in his book, Wildflowers of the Columbia Gorge. He wrote that the forests around Multnomah Falls were considered silver fir forests, yet as we walked along the trail the forest was thick with Douglas firs. Flummoxed, I asked Russ, "Where were the silver firs?"

Russ gave me a knowing smile and said that if this forest ever reached its mature stage, the silver firs would take over. He explained how silver firs can grow and take hold in an old-growth forest . . . then wait. That's right, wait. They stop growing and bide their time until the older trees topple over and create daylight, sometimes waiting

decades for their opportunity to flourish. I found that impossible to believe until I did some research and learned that silver firs more than a century old and barely seven feet tall have been found in densely shaded Pacific Northwest forests.



Kevin Gorman, right, with Friends members at the Annual Meeting. Photo: Richard Kolbell

The patience and persistence of the silver fir seems to offer a perfect metaphor for where Friends of the Columbia Gorge sits right now. As we head into the final

stage of our *Preserve the Wonder* campaign (see pages 8-9), I am reminded of the silver fir's patience eventually paying off, as we first met two of the landowners whose properties we are purchasing more than 17 years ago. As we support Eagle Creek fire restoration efforts and hikers clamor to revisit closed trails, we all need to call upon our silver fir patience and allow the forest to come back in its own time, not ours.

I've been thinking about those silver firs around Multnomah Falls, as it is likely many of them burned in the fire, since their thin bark would not be as fire resistant as some of their larger contemporaries. Nevertheless, future generations of silver firs will come forth, sprouting and then waiting patiently for their opportunity to shine.

Kevin Gorman, Executive Director kevin@gorgefriends.org





Kevin Gorman, Executive Director, kevin@gorgefriends.org Michael Lang, Conservation Director, michael@gorgefriends.org

f the passage of the Columbia River Gorge National Scenic Area Act was a grand statement to stop the residential sprawl of the Portland/ Vancouver metropolitan area, the public acquisitions in the 1980s of what we now call the Sandy River Delta and Steigerwald National Wildlife Refuge were emphatic exclamation points to that statement. With the support of Trust for Public Land, the U.S. Forest Service and U.S. Fish & Wildlife Service purchased more than 2,000 acres, ensuring that the western boundaries of the Columbia River Gorge National Scenic Area, from the Sandy River in Oregon to Gibbons Creek in Washington, would remain free of residential development.

The National Scenic Area calls for "protection and enhancement" of sensitive lands, and while these acquisitions were certainly protective measures, it is collaborative work over the last decade that is creating a transformational enhancement to bring both of these landscapes closer to their natural states.

#### **Sandy River Delta**

Once zoned as industrial land and owned by Reynolds Aluminum, the 1,400-acre U.S. Forest Service property is perhaps best known today as a dog-friendly natural area. Behind the scenes, though, significant efforts to restore habitat for both fish and wildlife are underway. In partnership with the Sandy River Basin

Watershed Council, Friends of the Sandy River Delta, Friends of Trees, and the Confluence Project, the Forest Service has removed a 750-foot earthen dam built in the 1930s, restoring the mouth of the Sandy to a braided shallow-water habitat beneficial to salmon and smelt.

Massive efforts to remove Himalayan blackberry have also been underway for decades, and thousands of trees have been planted to bring the landscape closer to its presettlement condition. But restoration efforts are not simply looking backward. In preparing for climate change, Friends of Trees has planted ponderosa pine, typically an east Cascade conifer, recognizing that a warm, drier climate is a likely scenario for the future.

# 66 Collaborative work over the last decade is bringing both of these landscapes closer to their natural states. 99

## The Steigerwald Lake National Wildlife Refuge


Just across the Columbia from the Sandy River Delta, Steigerwald Lake National Wildlife Refuge was also once zoned as industrial land, and was even proposed as a site for a nuclear reactor. Local birder Wilson Cady and others rallied the federal government to recognize the value of the land, and the U.S. Fish & Wildlife Service purchased the property a few years before the National Scenic Area came into existence. But the namesake of the refuge, Steigerwald Lake, is still mostly a memory, as a flood-control dike built after the 1964 floods turned the lake and its surrounding wetlands into farmlands. The U.S. Fish & Wildlife Service has brought much of the land back to support waterfowl rather than crops, but the dike is an overwhelming obstacle to real habitat improvements.

While flood control was the reason the dike was built, flood control is ironically what supports breaching the Steigerwald dike now, as part of the largest environmental restoration project in Gorge history. The Lower Columbia Estuary Partnership is leading a \$22 million effort to breach the dike in three sections, allowing water to come in from the Columbia for the first time in half a century. This inflow will create resting habitat for migrating salmon and provide year-round access for salmon and lamprey to the Gibbons Creek watershed. The project also supports flood control efforts downstream and is projected to save the Port of Camas-Washougal hundreds of thousands of dollars annually, funds that are necessary to pay the electrical costs of pumping water out of their industrial lands. Because of the environmental and economic benefits to this project, its partners and supporters run the gamut from U.S. Fish & Wildlife Service, Friends of the Columbia Gorge, and Vancouver Audubon to the Port of the Camas-Washougal, Bonneville Power Administration, City of Washougal, and Washington Department of Transportation.

#### **Steigerwald Shores**

Critical to the success of this restoration project is our land trust's acquisition of the 160-acre Steigerwald Shores property, part of our *Preserve the* 

Wonder campaign. By purchasing this property and allowing it to be part of the restored lands in the restoration area, the expanded project can scale up and pencil out from both a financial and habitat standpoint. In addition, the project will extend the existing trail system nearly a mile further east on to the Steigerwald Shores property. It will also bring our Gorge Towns to Trails vision one step closer to creating a trail connection between the towns of Washougal and Stevenson. Restoration work at Steigerwald is expected to begin in the spring and summer of 2019 and conclude in 2020.





# Staying Safe on the Trail

Burt Edwards, Communications Director, burt@gorgefriends.org

ast summer, what started as another beautiful Labor Day weekend in the Columbia Gorge transformed in a matter of hours, for some Gorge visitors, into a harrowing escape from a rapidly spreading wildfire. For more than 150 hikers near Eagle Creek, the fire's advance quickly cut off any easy escape, forcing them to shelter overnight.

While all the hikers were ultimately safely evacuated, the fire was a dramatic illustration of why all hikers should be prepared for the unexpected. In the wake of the fire, Friends of the Columbia

Gorge has taken a series of steps to better equip our hike leaders and shepherds with strategies and skills to handle emergencies.

Friends has offered guided hikes for decades, sharing the Gorge's beauty, resilience, and fragility with the public. A dedicated corps of volunteers and members serve as hike leaders and shepherds, and their passion and knowledge of natural history, flora and fauna, geology, and culture set our outings apart.

To optimize the experience for volunteers and hikers alike, Friends offers a hike leader and shepherd training each spring. With role playing and educational briefings, the day-long training takes new and experienced volunteers through the best practices, strategies, and skills needed to lead the best possible hike.


In response to the Eagle Creek fire, this year's training included a field simulation that illustrated the difficulty of spending a night outdoors during an emergency on a trail, and the importance of advance preparation for even the most leisurely hikes. The fire also created record demand for the training, with twice as many volunteers attending this year. Led by Outdoor Programs Coordinator Kate Lindberg and former Friends board member Jim Chase, a role-play exercise required trainees to break into subgroups and devise collective strategies to shelter overnight, using just the supplies each hiker had with them that day.

Trainees were then led through a group discussion exploring the pros and cons of their strategies. Jim demonstrated how to construct a makeshift emergency shelter using supplies he keeps in his standard-essentials hiking kit. During a working lunch, Kate offered a series of educational briefings.

Later, these trainees were able to build on these skills in a two-day Wilderness First Aid course. Led by NW Responder, this 16hour, hands-on, interactive class has been customized over the years specifically for Friends' hike leaders and shepherds.

For more information on becoming a hiker leader or shepherd with Friends' hike program, contact Kate Lindberg at katel@gorgefriends.org.





Michael Lang, Conservation Director, michael@gorgefriends.org

riends of the Columbia Gorge's efforts to stop coal and oil terminals and the trains carrying fossil fuels through the Gorge have been successful in protecting the National Scenic Area. The work has also helped combat global climate change by stopping the development of new fossil fuel infrastructure.

Yet unfortunately, the Management Plan for the Columbia River Gorge National Scenic Area does not currently address climate change. In the entire 461-page document that governs all land use and development outside of the urban areas in the Gorge, there is not one single mention of climate change and its impacts on the scenic, natural, cultural, or recreation resources of this national scenic treasure.

The Gorge's five major ecosystems are home to 800 species of flowering plants, 16 of which are endemic to the Gorge. Dozens of threatened and endangered animal species, some endemic, also live in the Gorge. Many

endemic wildflowers, the rare Larch Mountain salamander, and lowelevation pika populations, as well as endangered salmon runs, are likely to be impacted by

human-caused climate change. Yet the Management Plan gives no consideration to these species to protect their habitat from the impacts of climate change.

As temperatures increase, glaciers shrink, and snow pack decreases, ecosystems inevitably change. New insect infestations like the California five-spined ips, are already invading Gorge forests, killing ponderosa pines. Wildfires will become more frequent and more intense. Water will become scarce, affecting ecosystems, agriculture, and human needs.

The Columbia River Gorge Commission and the U.S. Forest Service are currently reviewing the National Scenic Area Management Plan to see if

Low-elevation pika populations inhabit the Gorge. Photo: Linda Steider

there is need for revision. In public scoping for the plan review, these agencies heard from hundreds of citizens and groups insisting that climate change adaptation must be a top priority during plan review. Thus far, these agencies have not made climate change a priority in their review of the Management Plan.

Please take a moment to visit **gorgefriends.org/planreview**, and find out how you can help make climate change a priority in the review of the National Scenic Area Management Plan. The future of the Gorge depends on it.

# Make a Gift to *Preserve the Wonder* and Get Your Donation Matched

We just crossed the \$5 million mark of our \$5.5 million goal, and with \$500,000 to go, we've launched a \$250,000 matching gift challenge. If we can raise \$250,000 from the public, two of our donors will match those funds with another \$250,000 and complete our campaign.



#### STEIGERWALD SHORES

#### 160 acres

The crown jewel of the campaign, Steigerwald Shores is adjacent to the Steigerwald Lake National Wildlife Refuge. It has nearly a mile of riverfront with views of Crown Point and Mount Hood. Acquisition provides for the expansion of the refuge, the largest habitat restoration project ever in the Columbia Gorge, as well as scenic protection, and additional public trails.



#### **UPLAND OAKS**

#### 55 acres

This lovely oak woodland on the hillside above Steigerwald Lake National Wildlife Refuge has been threatened by development that would remove existing trees. Acquisition will ensure that this vital upland oak habitat is preserved.



#### **CAPE HORN VISTA**

#### 58 acres

This beautiful property adjacent to the popular Cape Horn Trail is currently fenced off, routing hikers away from the bluff. Acquisition allows for an extended Cape Horn trail with a magnificent view, completing the vision of Friends founder, Nancy Russell, for the area.



#### **DUNCAN CREEK**

#### 50 acres

Duncan Creek is a magical land of moss, ferns, and waterfalls. The forest we seek to protect is just upstream and located between two large swaths of public land. Acquisition of the land protects it from logging and ensures water quality in the stream. It also makes a 17-mile trail from Cape Horn to Beacon Rock possible.



#### **TURTLE HAVEN**

#### 64 acres

For more than 20 years, the Washington Department of Fish and Wildlife and the Oregon Zoo have collaborated on conservation of the endangered western pond turtle on this private land. Acquisition will protect the habitat and allow turtle recovery to continue.



#### **COYOTE MEADOW**

#### 10 acres

This oak-studded grass savannah is surrounded by the public lands of Catherine Creek and Coyote Wall, an area renowned for hiking and mountain biking. Acquisition expands the recreation area and creates a continuity of land use.



#### LYLE PEAK

#### 25 acres

This peak is one of the highest points in the eastern Gorge and is adjacent to state land that is managed for the protection of the endangered western gray squirrel. Acquisition preserves the habitat and will one day offer a trail with views of the Gorge.



To discuss details of your gift please contact Development Officer, Pam Davee at 971-634-2036 or Pam@GorgeFriends.org

Learn more: PreserveTheWonder.com



# Trailhead Ambassadors Cover the Region

Maegan Jossy, Outreach Manager, maegan@gorgefriends.org

crush of hikers typically visit Dog Mountain each May and June to experience one of the Pacific Northwest's greatest wildflower shows. This has led to traffic congestion and safety issues on Washington State Hwy 14, presenting challenges for local communities.

Friends of the Columbia Gorge partnered with the U.S. Forest Service over a five-week period last May-June to provide nearly 150 volunteer hours of trailhead ambassador services to promote the Dog Mountain shuttle and provide advice for hikers at the trailhead. Trailhead ambassadors also served as an on-the-ground presence to help discourage car break-ins.

Because of the success of this program and the increased need for better educated

hikers in the Mount Hood National
Forest and the entire Columbia River
Gorge National Scenic Area, several new
partners — including the Mount Hood and
Columbia River Gorge Regional Tourism
Alliance and the Oregon Parks and
Recreation Department — have joined this
year's effort. The Trailhead Ambassador
program is designed to work in tandem
with other efforts, to help proactively
provide as much information to the public
as possible on available hiking options in
the aftermath of the Eagle Creek fire.

Overseeing this program is Friends' Trailhead Ambassador Coordinator Ali Smith. Ali joined Friends in February and previously served as a volunteer. Before joining Friends, she received her Bachelor's degree in environmental studies and geography at Ohio Wesleyan University and worked in customer service in the outdoor apparel industry.



Trailhead Ambassador Coordinator
Ali Smith

Over 80 people have signed up to volunteer at trailheads and have completed the required four-hour training. Volunteer trailhead ambassadors will be placed at some of the busiest trailheads in the Mt. Hood National Forest and the Columbia River Gorge National Scenic Area - including Multnomah Falls, Latourell Falls, Dog Mountain, Cape Horn and Trillium Lake - on the weekends during peak season. The volunteers also will answer hiking and Eagle Creek fire-related questions, promote responsible hiker ethics like Leave No Trace principles and steer people to ReadySetGorge.com, an online resource to help visitors plan their hiking trips in the Gorge.

To get involved and to sign up for a future Trailhead Ambassador training, visit gorgefriends.org/ambassador.

### New Columbia Gorge Car-Free Site Launches

Ready to plan your next trip through the Gorge?
Visit the new website **columbiagorgecarfree.com**to see your best options for exploring and getting
to and from the Gorge car-free.





#### Photos: Mika Barrett

#### Mika Barrett, Stewardship Volunteer Coordinator, mika@gorgefriends.org

The Eagle Creek fire swept through the Gorge forest quickly, burning away underbrush and moss while leaving much of the upper tree canopy untouched. Eight months later, these areas are starting to green up as the forest floor returns to life.

Sightings of ferns, trillium, and other spring blossoms are being reported, as newly exposed soil with ample sunlight and moisture enables plants and tree seedlings to sprout for the first time in decades. Unfortunately, not all of those blooms are welcome.

Invasive plants with names like garlic mustard, shiny geranium, and Herb Robert are a serious ecological threat in the Gorge. These and other invasive plants can out-compete native plants, causing economic, ecological, and even humanhealth related harm.

Even before the Eagle Creek fire, invasive plants were degrading wildlife habitat and increasing trail maintenance costs in the Gorge. But in this first year after the fire, the newly exposed soil is an invitation for an invasive plant invasion.

Friends of the Columbia Gorge has partnered with the U.S. Forest Service and the Oregon Parks and Recreation Department to focus on mitigating the spread of invasive plants during this first season after the fire. The timing of this work is critical while the trails are closed to public access, since invasive plants are most commonly introduced by human activity and seeds hitchhiking on boots, vehicle tires, and pets.

Friends' strategy is to focus on mitigating weed infestations in the fireaffected areas, implemented through



Invasive false brome, sprouting at Tanner Creek, near Wahclella Falls in the burned area.

volunteer work parties. Friends' staff have been actively working with U.S. Forest Service and Oregon State Park rangers to identify areas where non-native plants are present or likely to get established and spread. Friends' volunteers will manually remove invasive plants at key trailheads and access points surrounding the burned areas.

As part of a multi-phase process, these initial efforts will set the stage to re-establish native plants. After manually removing the invasives, our volunteer stewardship parties will work in partnership with land managers this coming fall and winter to plant native vegetation within the newly created open areas to avoid recolonization by weeds.

The fire has long been contained, but the focus on mitigating weed infestations in the burned areas will continue for years to come. For information on volunteering this summer and fall, please visit gorgefriends.org/stewardship.

Regular stewardship updates and related news are available now on our new stewardship email list. Subscribe at gorgefriends.org/firestewardship. <a></a>



# Giving for the Future

Kate Harbour, Membership Coordinator, kateh@gorgefriends.org

Elizabeth "Katie" Barker had a lifelong connection to the Columbia Gorge, with family ties to the Gorge's agricultural and industrial history. In 1884, her greatgrandfather started a paper mill in Camas, Washington, and in 1906, her grandfather bought an orchard across the Columbia River in Parkdale, Oregon. In 1937, as a young girl, Katie lived in Cascade Locks while her father worked as an engineer constructing Bonneville Dam.

Katie spent many happy summers on her family's orchard, and she helped in its operations however she could, doing everything from laying the original irrigation system to baking pies with the farm's Gravenstein apples.

As an adult, Katie was aware that much of the privilege she enjoyed in her life grew out of her family's roots in the Gorge. Katie included Friends of the Columbia Gorge in her estate plans as a way to take something from her family's legacy and pay it forward to the Gorge for the future. According to her daughter, Betty, "Our mother hoped, as we do, that her gift will inspire others to give of themselves to cherish and protect the Gorge and the Hood River Valley."



Elizabeth "Katie" Barker

We are so grateful for Katie's generous foresight, and to her children Betty, Charles, and Neil for sharing her story.



#### Kate Harbour, Membership Coordinator, kateh@gorgefriends.org

hen Friends Board Vice Chair Debbie Asakawa started her women's hiking group, Trail Mix, she had three simple goals: build community, get some exercise, and spend more time outdoors. Eleven years later and 200 members strong, Trail Mix has fulfilled those hopes, and evolved into so much more.

Going beyond day-hikes, Trail Mixers deepen their connection to the Gorge through their volunteer work with a variety of nonprofits and public agencies. If you've hiked in the Gorge, you've likely seen their work at the Cape Horn trail, Mosier Plateau, or maybe talked to one of them volunteering as a Trailhead Ambassador.

When the *Preserve the Wonder* campaign was announced last year, the

women of Trail Mix saw a new way to give back to the Gorge and jumped in with their characteristic enthusiasm. Together, Trail Mix members have given over \$250,000 to *Preserve the Wonder*. Not one of them could have done this alone, but together, they have moved the needle for Gorge protection.

The two properties that are bookends of the campaign, Steigerwald to the west and Lyle to the east, are two areas frequented by Trailmixers, and behind every gift there is a personal connection to the land. For Susie Masin it's with Steigerwald Shores: "I love the accessibility factor at Steigerwald. It is a gateway for any age and ability." She also cites the powerful interface with wildlife, no matter the season, "whether spying the first tundra swan of the

season or observing ten lazy turtles sunning on a log."

For many Trail Mix members, including Susie, the *Preserve the Wonder* campaign is a connection between the past, present, and future of the Gorge. Susie notes, "My husband and I recently gave again in my mother's memory because she bestowed upon me the love for nature. I feel these donations are investments that will foster a new generation of nature lovers and preservationists."

Their impact is evident in the Gorge, but Trail Mix isn't done yet. The match challenge has inspired new enthusiasm, and Trail Mixers hope to raise another \$50,000 by the end of the campaign.

Thank you, Trail Mix!

# A Lasting Donation: Good's Woods

Sandy Wright, Development Director, sandy@gorgefriends.org

s we wrap up our *Preserve the Wonder* land acquisition campaign, an unexpected donation was recently offered to us in the form of land.

The Good family, with whom the land trust worked to purchase the 50-acre *Duncan Creek* property, is now donating an additional 50 acres of their land, with Duncan Creek running through the heart of it.

Late in our *Preserve the Wonder* fundraising campaign, following the purchase of *Duncan Creek*, a member of the Good family approached us about purchasing an additional 50-acre tract. We explained the current campaign and our need to complete fundraising in order to purchase the lands already secured. Because of the timing, we let them know that, regrettably, we wouldn't be able to purchase their additional acreage. Within days, the

family member got back to us. She had decided to donate the property to the campaign, with two special stipulations. First, the land is never to be logged, and the second request was that we name the property Good's Woods, in honor of her parents Vern and Virginia Good. We happily agreed to both of those conditions.


The Gorge has long inspired a strong sense of connection and legacy in many people, and the land around Duncan Creek is a prime example. Friends board member Mia Prickett is a member of the Confederated Tribes of the Grand Ronde and the great-great-granddaughter of Chief Tulmuth. A century ago, Chief Tulmuth was the leader of the Watlala band of Cascade Indians and resided in the mid-Columbia Gorge. His daughter, known as Indian Mary, was Mia's great-grandmother.

Indian Mary was a strong woman whose tenacious determination to stay on her family's homeland, despite efforts to forcibly remove her, succeeded.

The Skamania County creek that runs just west of Duncan Creek is named Indian Mary Creek, after Mia's greatgrandmother. Part of Indian Mary's land was eventually given by her family to the U.S. Fish & Wildlife Service to be part of Franz Lake National Wildlife Refuge.

At gorgefriends.org/goods-woods, you can watch our short video where Mia describes the story of the land and her family's history in the area.

One year ago, we began our *Preserve* the Wonder campaign as an effort to protect seven magnificent properties. Thanks to the Good family's love of the land and sense of legacy, that number is now eight.





## Special Gifts Tribute Gifts January 23, 2018 – April 12, 2018

In Honor of Justin Alquist Hartnett Homes Group

In Honor of Debbie Asakawa and **Gwen Farnham** 

Laurie Turney

In Honor of Carol Boyer Arianne C. Boyer

In Honor of Jim Chase Jay and McKay Nutt

In Honor of Johnny Garth Georgina Garth

In Honor of Kevin Gorman Kathleen Karey Reid

In Honor of David H. Kim Andrew Kim

In Honor of Sue McGee Joan Shannon

In Honor of Cheryl Strayed **Bridget Buckley** 

In Honor of Tara Vanselow Kathleen Farrell

In Honor of Barbara Robinson Alice Stevens

In Honor of Laura Van Fleet Janet Van Fleet

In Honor of John K. Vitas Pat Towle

In Honor of Pat and Macy Wall Holly Wall

In Memory of Marjorie Sue Abramovitz Dr. Marshall Goldberg

In Memory of Steve W. Ammons Teresa Ammons

In Memory of Roger Bachman Meredith and William Savery

In Memory of Shirley Jean Bienerth Cascade Sports Car Club

In Memory of Dennis Buchanon Donald and Shirley Clark

Robert Inman

In Memory of Helen and Oliver Dalton Christine Dalton, Patrick Byrne, and Trystan Byrne

In Memory of Carroll and Ida Dubuar Anonymous Paula S. Barnes

In Memory of Ida Dubuar Burt E. Schuman

In Memory of Irving and Julie Harris Dr. Andy Harris

In Memory of William and Julianne Harris Laurel Harris

**In Memory of Nancy Jackson** Anne Kelly

In Memory of Patricia Jensen Florence Levy Kyndra Needham-Blue

In Memory of Russ Jolley Betsy Toll

In Memory of Thomas Jones Terrie Jones

In Memory of Gloria Ladum Karen Gardner

In Memory of Martha Lawrence Josh Lawrence

In Memory of Tom Lawson Lois Engel

In Memory of Kyle Macko Peggy Macko

In Memory of Arthur and Hazel Mielke Jean Avery

In Honor of Norma Reich Deborah Thomas

In Memory of Nancy Russell Michael Rummerfield

In Memory of Ruth and Howie Smith Barbara Smith

In Memory of Alice Wanke Stephens

Gail Beaudain John and Patricia Bentley Judith Berger Janet Callum Sonja Connor Barbara Giesy Betty and Joseph Labadie Ina Potter Judith Rice Larry Richards Marvin, Maria, Andrew, and Joshua Stober Doug and Kathy White

In Memory of Verla Thomas Deborah Thomas

Tom Nelson

In Memory of Matthew Winthrop Richard Lira and Gretchen Taylor



Friends of the Columbia Gorge

P.O. Box 40820, Portland, Oregon 97240-0820



gorgefriends.org/subscribe







€ © @gorgefriends

Before you leave home, get Ready, Set, GOrge!



Nonprofit Org U.S. Postage **PAID** Portland, OR Permit No. 2623